






# **Supporting Marine Spatial Planning (MSP)**

**Contacts:** Bill Sanderson (W.G.Sanderson@hw.ac.uk), Dan Harries, Hamish Mair, Jo Porter, Sandy Kerr, Kate Johnson, Teresa F. Fernandes

**Unprecedented national and** international development in MSP



## **Opportunities that combine Blue Growth** and Blue Economy

- Multiuse of space
- Socio economic context

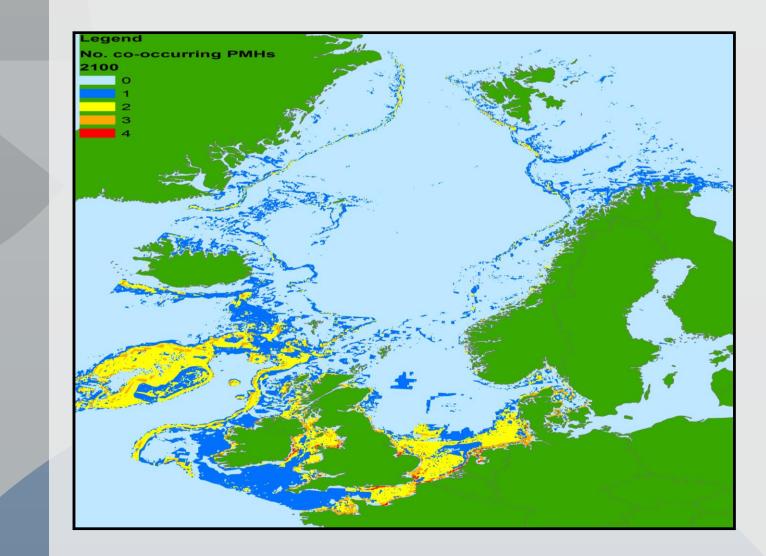
#### Solving MSP information needs.

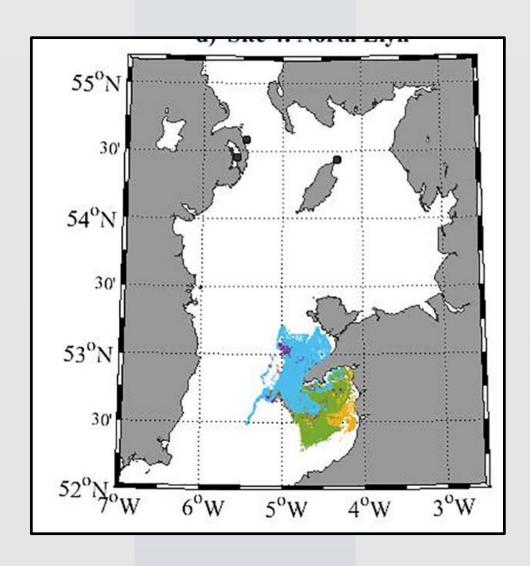
- MPAs in NE Atlantic, Caribbean and East Pacific
- Survey for industry and government clients
- Internationally certified scientific diver training

### Spatial management into the future

Habitat and connectivity models

Fifty year track-record of survey and scientific diving support industry and government's spatial management information needs.






To underpin Marine Protected Area networks, models predict future niches and the connectivity of protected habitats in a changing climate (Gormley et al. 2015a,b, Mcwhinnie et al., 2015).

### Providing advice to government and other stakeholders

Oil & Gas Desalination **Floating or Fixed Offshore wind** Wave





Before and after: Incompatibility of trawling with a



HWU is a partner in MARIBE, a Horizon2020 project that aims to unlock the potential of multi-use of space in the offshore economy

protected habitat type shows spatial management needs throughout MPA network (Cook et al. 2013)

#### References

Cook et al. (inc. Porter and Sanderson), 2013. PLOS ONE, 8. Gormley et al. (inc. Porter & Sanderson), 2015a. PLOS ONE, 10. Gormley et al. (inc. Porter, Bell, Sanderson), 2015b. Marine Policy, 53. Gormley et al. (inc. Porter, Fernandes, Sanderson), 2014. Mar Policy, 47. Mcwhinnie et al. (inc. Fernandes), 2015. Ocean and Coastal Manag., 103.